

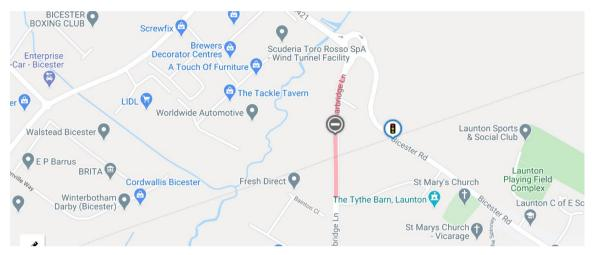
EWR Traffic Management Updates:

Location: Charbridge Lane

Traffic management measure: Road diversion

Duration: active until 24/12/2021

Map of the area:



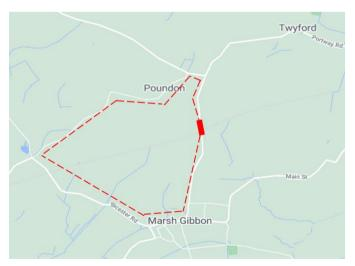
Location: Station Road, Marsh Gibbon

Traffic management measure: 4 way traffic lights

Duration: until 14/05/2021

Reason: installed for safety purposes to ensure that the construction traffic does not conflict with general traffic.

There will be a second closure for the reconstruction of the bridge from 31/08/2021 to 15/10/2021:







Location: Stratton Audley Road, Poundon

Traffic management measure: Road closure

Duration: the following weekends-

- 08/05/2021 to 09/05/2021
- 15/05/2021 to 16/05/2021
- 22/05/2021 to 23/05/2021
- 29/05/2021 to 30/05/2021

Reason: Repairs and resurfacing works

The team will work their way up the area of the road highlighted in the map below:



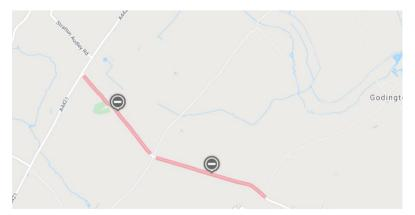
Location: Street Through Stratton Audley Park, Stratton Audley, Part of A4221 Bicester Road, Fringford

Traffic management measure: Road closure & 2 way traffic lights

Duration: 29/05/2021 to 30/05/2021

Reason: To facilitate resurfacing, road markings and kerb works

Map of the area:







Location: Station Road, Launton Traffic management measure: Road closure Duration: until 25/03/2022 Reason: for the construction of the new road alignment Map of the area:



Location: Steeple Claydon Road, Twyford (also referred to as Main St, Charndon)

Traffic management measure: Road closure

Duration: 10/05/2021 to 06/08/2021

Reason: bridge strengthening and repair works:







Location: Bicester Road, Marsh Gibbon

Traffic management measure: 4 way traffic signals

Duration: 12/04/2021 to 11/06/2021

Reason: to assist with access to the works

This road is also closed from 28/03/2022 to 17/06/2022 to rebuild the bridge:



London Road, Bicester will be closed to facilitate alterations to the signalling system and level crossing from 28/08/2021 to 02/09/2021.

